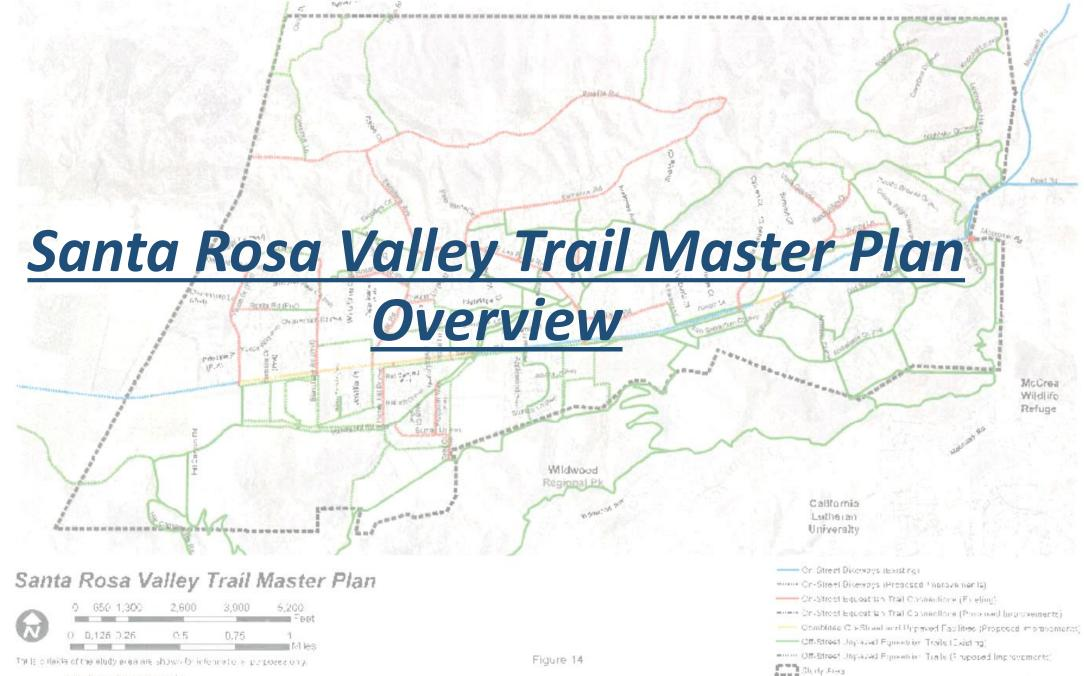
General Plan Amendment to Incorporate and Reference the Santa Rosa Valley Trail Master Plan

Ventura County Board of Supervisors
October 20, 2015



Assessment Report

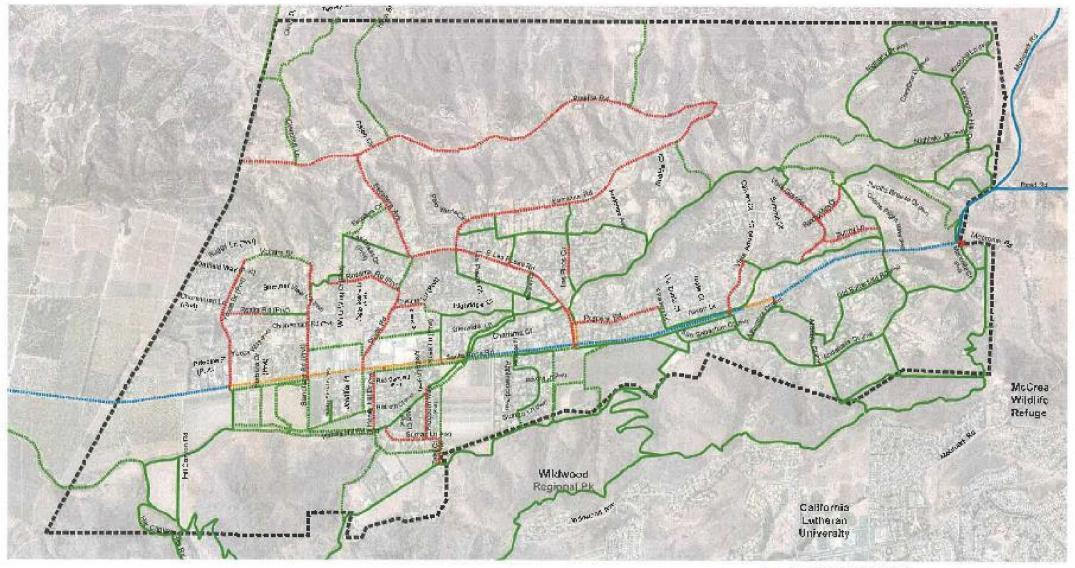
- Current Trail Network
- Regional Connectivity
- Trail Network Gaps
- Physical Constraints
- Property Access

Design Standards & Guidelines


- Trail Width & Grades
- Trail Surfaces
- Drainage
- Signage
- Fencing

Operations & Maintenance Guidelines

- Trail Surface/Sweeping
- Vegetation/Landscaping
- Litter
- Signage
- Safety



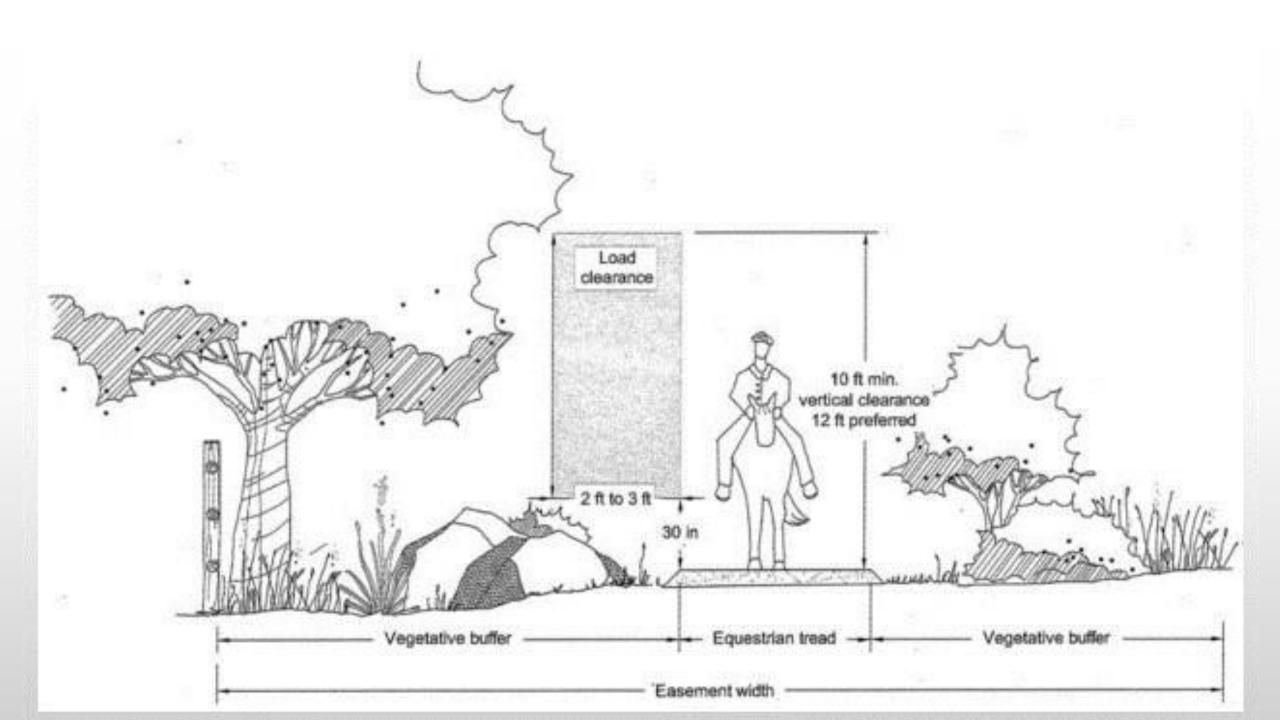




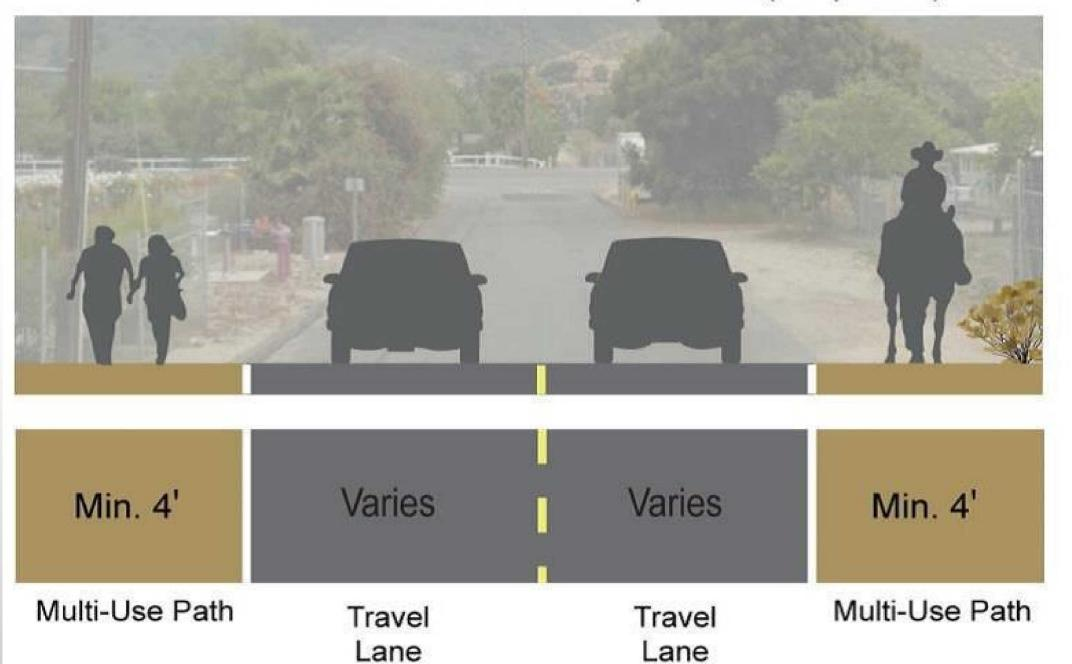
. The is directly of the eludy energiate shown for informational purposes only.

Some Back sallsy on Martier Jon.

Figure 14



Residential Roads in New Developments (Proposed)



Proposed Amendments

- 4.10 Parks And Recreation (GPP)
- 4.2.1 Modes of Transportation (Appendix)
- 4.10.2 Provision of Recreational Facilities(Appendix)
- Fig. 4.10.2 Regional Recreation Facilities table (Appendix)
- Fig. 4.10.3b Regional Recreation Facilities map Property Access (Appendix)

Proposed Amendments to General Plan - Goals, Policies and Programs

4.10 Parks And Recreation

"In addition, the County partnered with a private non-profit organization, Santa Rosa Valley Trail, Inc., and prepared the Santa Rosa Valley Trail Master Plan, approved by the Board of Supervisors on December 9, 2014 and herein incorporated, which establishes a trail system to serve equestrians, pedestrians and bicyclists in the Santa Rosa Valley."

Figure 4.10.2
Regional Recreation Facilities (cont.)

Name	Agency	Ampitheatre (Bowl)	Auditorium	Botanical Garden	Day Use Beach	Equestrian Center	Fairground	Golf Course	Historical Site	Marina	Shooting Range	Museum, Arts/Conferences	Model Planes/Ultra Lights	Nature Center	Organized Group Camping	Picnic Grounds	Picnic Grounds/Group	RV Camp	Sports Center	Tent Camping	Trail	Vista Point
Ranch Serra Vista/Satwiwa	S&A								×			×		✓		✓				×	✓	×
Rincon Parkway	В				✓													✓				
Rincon Point	Α				✓																	×
River Ridge	G							_/													×	
Sage Ranch	K																					
San Buenaventura Beach	Α				✓											\	×					
Santa Rosa Valley Trails	<u>P&B</u>																				<u>*</u>	
Saticov (CC)	Р																					
Saticoy (GC)	В							✓														
Seabee (GC)	0							v										7				
Silverstrand	В				✓																	
Simi Hills (GC)	K							✓														
Simi-Lake Piru Corridor	K																				×	
Soule	В							✓								✓	✓					
Steckel	В													1	1	1	1				~	
	Key																					

A = State of California

B = County of Ventura

C = City of Ojai

D = City of Santa Paula

E = City of Fillmore

F = City of San Buenaventura

G = City of Oxnard

H = City of Port Hueneme

I = Pleasant Valley Rec & Pks District

J - Conejo Rec & Pks District

K = Rancho Simi Re & Pks District

L = Casitas Municipal Water District

M = United Water Conservation District

N = Los Padres National Forest

O = Other Public

P = Private

S = National Park Service

T = City of Thousand Oaks

V = Ventura Port District

W = Conejo Open Space Conservation Agency

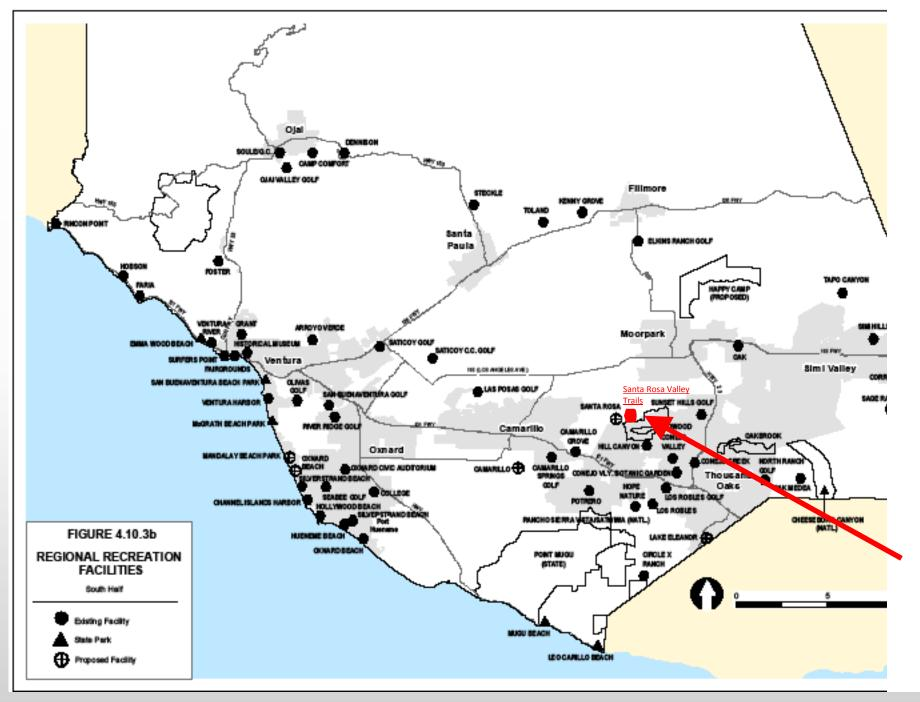
✓ = Existing Facilities

★ = Proposed Facilities

(GC) Golf Course

(CC) County Club

The addition of a reference to the Santa Rosa Valley Trails would be included in Fig. 4.10.2 - the Regional Recreation Facilities table, as shown here.



The addition of a reference to the Santa Rosa Valley Trails would be included in Fig. 4.10.3b - the Regional Recreation Facilities map, as shown here.

Recommendations

- Certify that your Board has read and considered all information and comments.
- Find that the proposed amendment is exempt from CEQA pursuant to Sec. 15061(b)(3) of the guidelines.
- **Find** that the proposed amendment is in the interest of public health, safety or general welfare; and it is consistent with the General Plan.
- Adopt the Resolution (Exhibit 6) in order to adopt the General Plan Amendment (Exhibit 7)
- **Specify** the Clerk of the Board as the custodian of the public record.